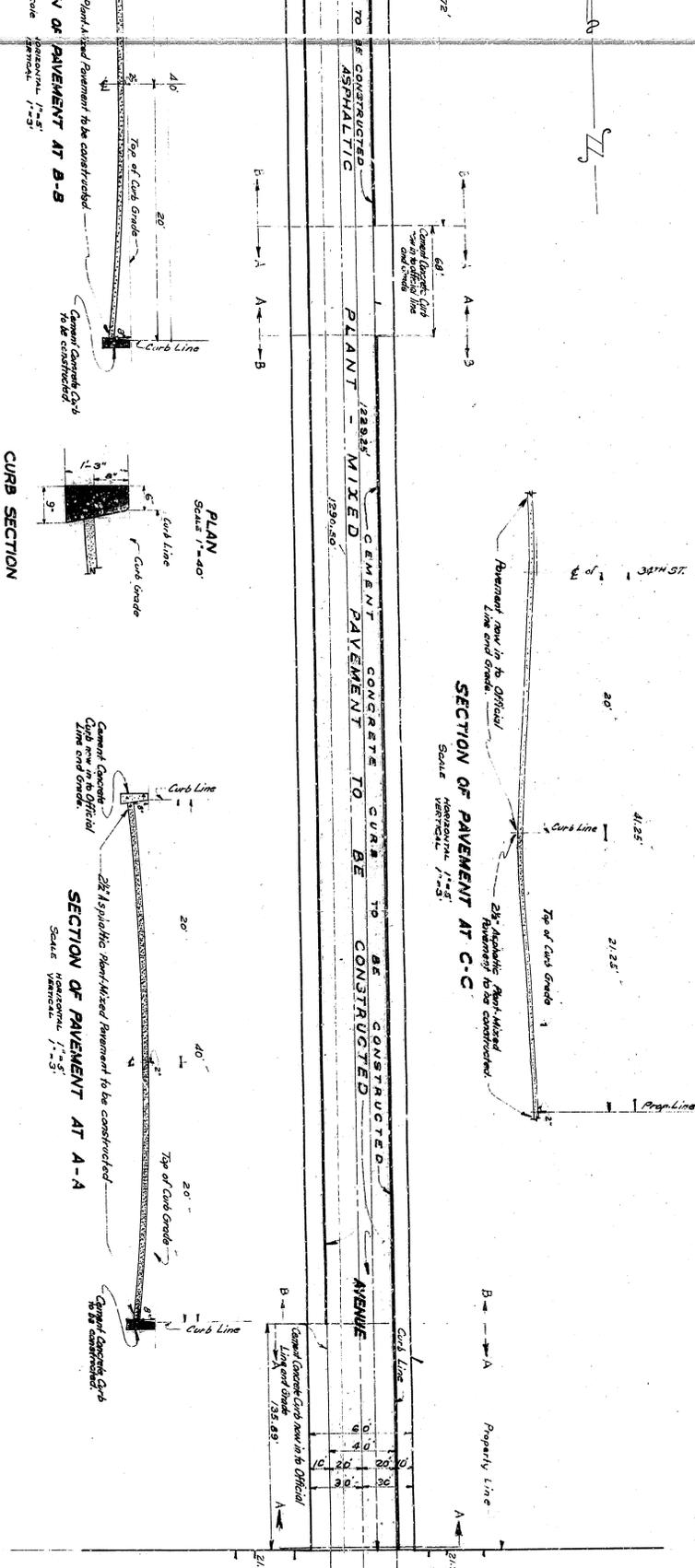


PLAN NO 1793
FOR THE IMPROVEMENT OF
SEPULVEDA AVENUE
BETWEEN
MARSHALL BOULEVARD AND 34TH STREET
IN THE
CITY OF SAN BERNARDINO
CALIFORNIA

AUGUST 1948

PLAN ADOPTED September 7, 1948

R. D. FORSYTHE
Acting City Engineer

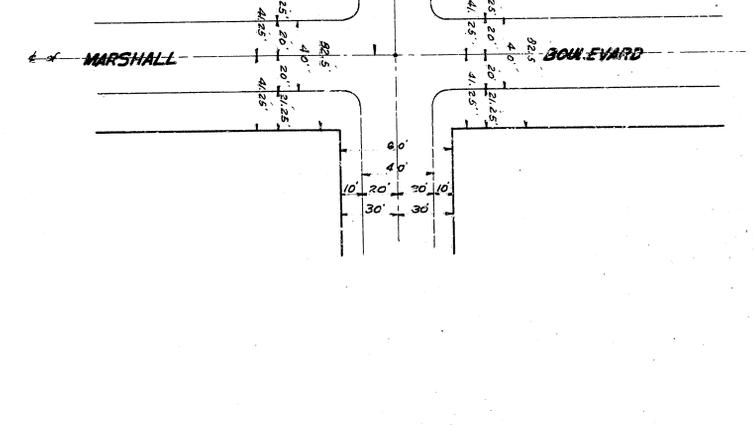


PLAN
SCALE 1"=40'

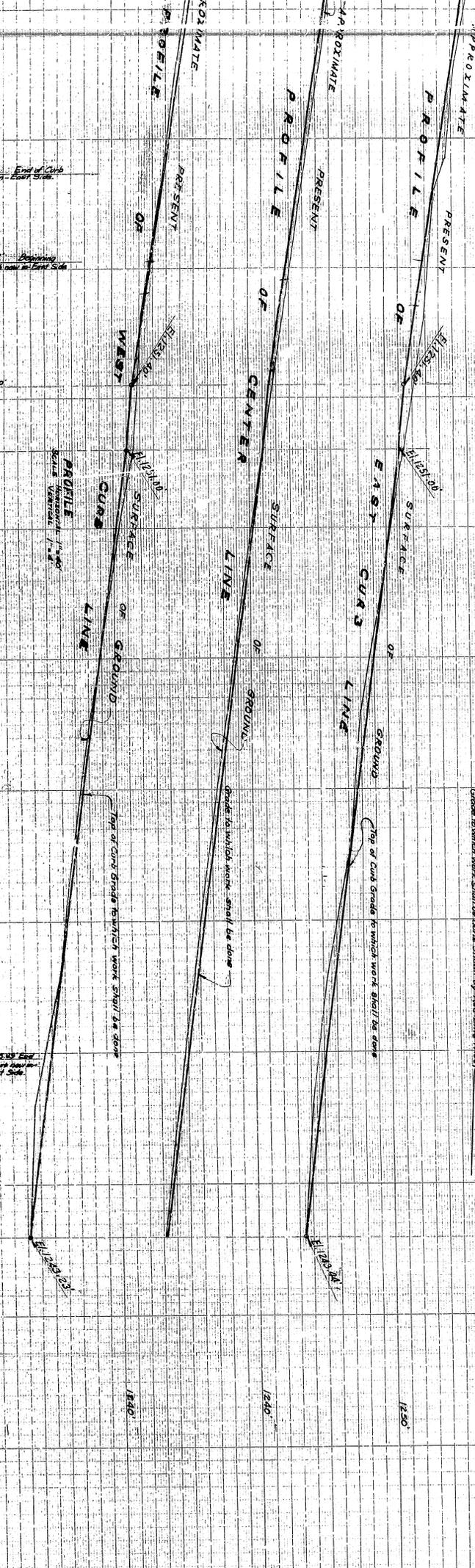
SECTION OF PAVEMENT AT C-C
SCALE HORIZONTAL 1"=5'
VERTICAL 1"=5'

SECTION OF PAVEMENT AT A-A
SCALE HORIZONTAL 1"=5'
VERTICAL 1"=5'

CURB SECTION
SCALE 3/4"=1'



PROFILE LEGEND
Approximate Present Surface of Ground shown by black line. This grade to which work shall be done shown by red line. This is the grade to which work shall be done.



LEGEND

1. Proposed Pavement to be constructed

2. Proposed Concrete Curb to be constructed

3. Proposed Concrete Curb to be constructed

4. Proposed Concrete Curb to be constructed

5. Proposed Concrete Curb to be constructed

6. Proposed Concrete Curb to be constructed

7. Proposed Concrete Curb to be constructed

8. Proposed Concrete Curb to be constructed

9. Proposed Concrete Curb to be constructed

10. Proposed Concrete Curb to be constructed

11. Proposed Concrete Curb to be constructed

12. Proposed Concrete Curb to be constructed

13. Proposed Concrete Curb to be constructed

14. Proposed Concrete Curb to be constructed

15. Proposed Concrete Curb to be constructed

16. Proposed Concrete Curb to be constructed

17. Proposed Concrete Curb to be constructed

18. Proposed Concrete Curb to be constructed

19. Proposed Concrete Curb to be constructed

20. Proposed Concrete Curb to be constructed

21. Proposed Concrete Curb to be constructed

22. Proposed Concrete Curb to be constructed

23. Proposed Concrete Curb to be constructed

24. Proposed Concrete Curb to be constructed

25. Proposed Concrete Curb to be constructed

26. Proposed Concrete Curb to be constructed

27. Proposed Concrete Curb to be constructed

28. Proposed Concrete Curb to be constructed

29. Proposed Concrete Curb to be constructed

30. Proposed Concrete Curb to be constructed

31. Proposed Concrete Curb to be constructed

32. Proposed Concrete Curb to be constructed

33. Proposed Concrete Curb to be constructed

34. Proposed Concrete Curb to be constructed

35. Proposed Concrete Curb to be constructed

36. Proposed Concrete Curb to be constructed

37. Proposed Concrete Curb to be constructed

38. Proposed Concrete Curb to be constructed

39. Proposed Concrete Curb to be constructed

40. Proposed Concrete Curb to be constructed

41. Proposed Concrete Curb to be constructed

42. Proposed Concrete Curb to be constructed

43. Proposed Concrete Curb to be constructed

44. Proposed Concrete Curb to be constructed

45. Proposed Concrete Curb to be constructed

46. Proposed Concrete Curb to be constructed

47. Proposed Concrete Curb to be constructed

48. Proposed Concrete Curb to be constructed

49. Proposed Concrete Curb to be constructed

50. Proposed Concrete Curb to be constructed

51. Proposed Concrete Curb to be constructed

52. Proposed Concrete Curb to be constructed

53. Proposed Concrete Curb to be constructed

54. Proposed Concrete Curb to be constructed

55. Proposed Concrete Curb to be constructed

56. Proposed Concrete Curb to be constructed

57. Proposed Concrete Curb to be constructed

58. Proposed Concrete Curb to be constructed

59. Proposed Concrete Curb to be constructed

60. Proposed Concrete Curb to be constructed

61. Proposed Concrete Curb to be constructed

62. Proposed Concrete Curb to be constructed

63. Proposed Concrete Curb to be constructed

64. Proposed Concrete Curb to be constructed

65. Proposed Concrete Curb to be constructed

66. Proposed Concrete Curb to be constructed

67. Proposed Concrete Curb to be constructed

68. Proposed Concrete Curb to be constructed

69. Proposed Concrete Curb to be constructed

70. Proposed Concrete Curb to be constructed

71. Proposed Concrete Curb to be constructed

72. Proposed Concrete Curb to be constructed

73. Proposed Concrete Curb to be constructed

74. Proposed Concrete Curb to be constructed

75. Proposed Concrete Curb to be constructed

76. Proposed Concrete Curb to be constructed

77. Proposed Concrete Curb to be constructed

78. Proposed Concrete Curb to be constructed

79. Proposed Concrete Curb to be constructed

80. Proposed Concrete Curb to be constructed

81. Proposed Concrete Curb to be constructed

82. Proposed Concrete Curb to be constructed

83. Proposed Concrete Curb to be constructed

84. Proposed Concrete Curb to be constructed

85. Proposed Concrete Curb to be constructed

86. Proposed Concrete Curb to be constructed

87. Proposed Concrete Curb to be constructed

88. Proposed Concrete Curb to be constructed

89. Proposed Concrete Curb to be constructed

90. Proposed Concrete Curb to be constructed

91. Proposed Concrete Curb to be constructed

92. Proposed Concrete Curb to be constructed

93. Proposed Concrete Curb to be constructed

94. Proposed Concrete Curb to be constructed

95. Proposed Concrete Curb to be constructed

96. Proposed Concrete Curb to be constructed

97. Proposed Concrete Curb to be constructed

98. Proposed Concrete Curb to be constructed

99. Proposed Concrete Curb to be constructed

100. Proposed Concrete Curb to be constructed

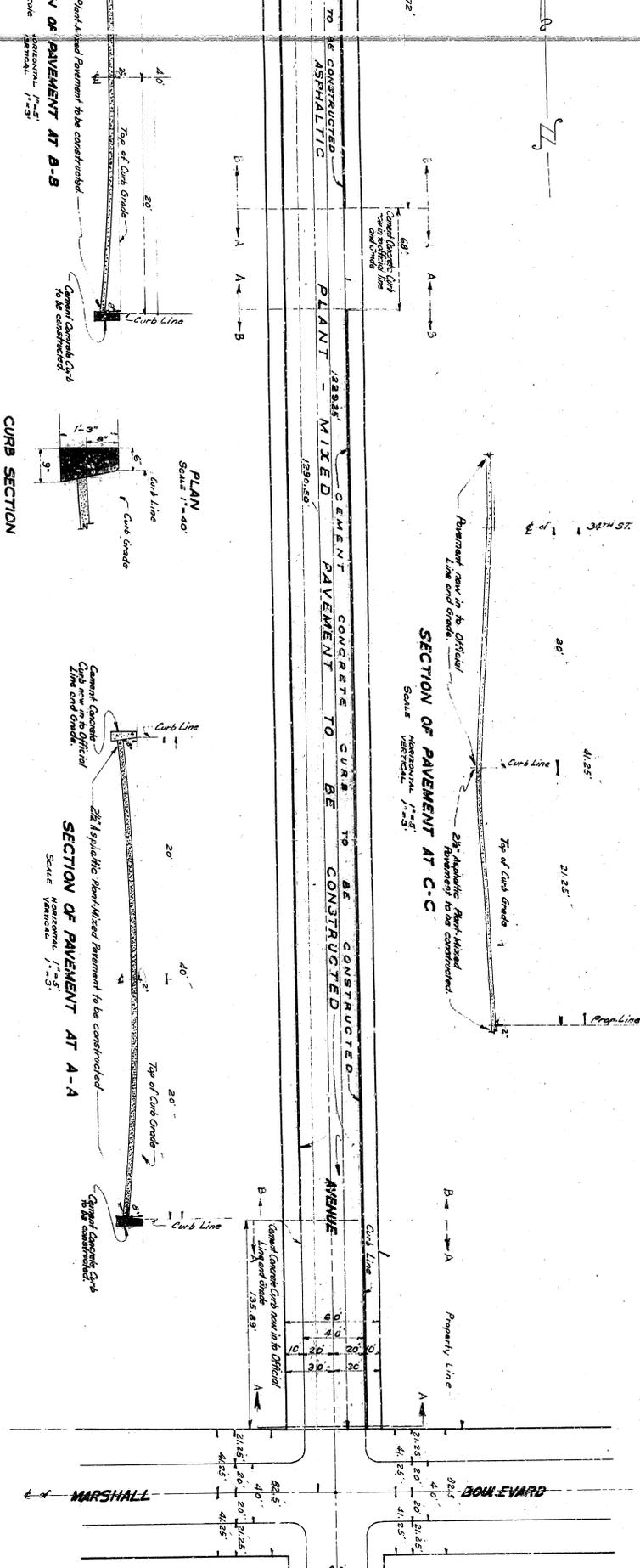

FR-M-B-111-15

PLAN NO 1793
FOR THE IMPROVEMENT OF
SEPUVEDA AVENUE
BETWEEN
MARSHALL BOULEVARD AND 34TH STREET
IN THE
CITY OF SAN BERNARDINO
CALIFORNIA

AUGUST 1948

PLAN ADOPTED September 7, 1948

R. D. FORSYTHE
Acting City Engineer



PLAN
SCALE 1"=40'

SECTION OF PAVEMENT AT C-C
SCALE HORIZONTAL 1"=5'
VERTICAL 1"=5'

SECTION OF PAVEMENT AT A-A
SCALE HORIZONTAL 1"=5'
VERTICAL 1"=5'

CURB SECTION
SCALE 3/4"=1'

PROFILE LEGEND

Approximate Present Surface of Ground shown by black lines here
Grade to which work shall be done shown by red lines here

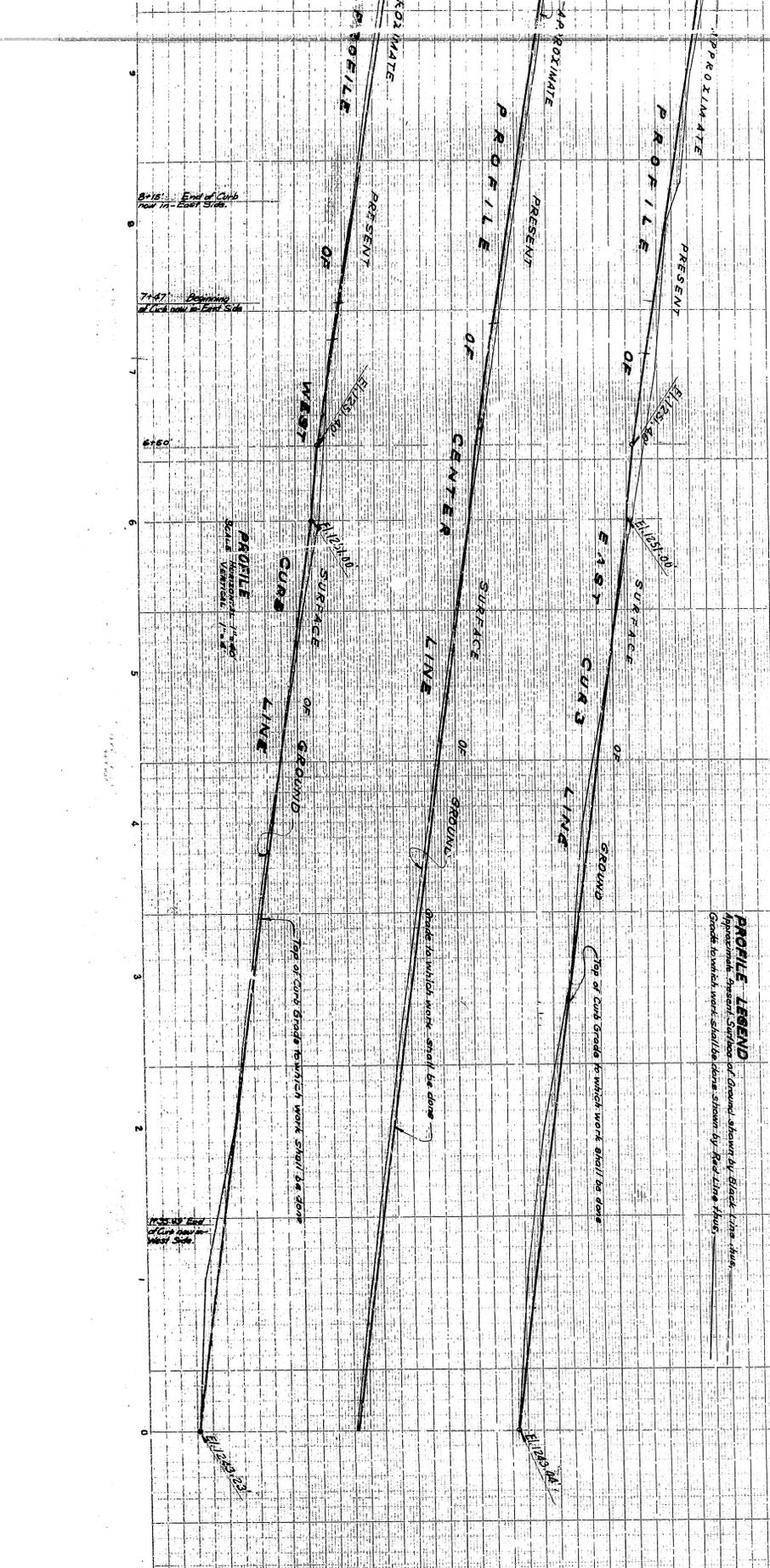
General Concrete Curb to be constructed shown in plan this: _____
in section this: _____

TITLE TO STREET
SEPUVEDA AVENUE (between 34th St. and 34th St.) was
dedicated by the City of San Bernardino, California,
in 1905, and is shown on the map of the City of San
Bernardino, California, as a public street.

GRADE DIMINUTION
Grade of Sepulveda Avenue was diminished by
the City of San Bernardino, California, in 1947,
and is shown on the map of the City of San Bernardino,
California, as a public street.

DATE
This plan was prepared by the City of San Bernardino,
California, on August 1, 1948.

FR-M.B. 11-1-48



PLAN
SCALE 1"=40'

SECTION OF PAVEMENT AT C-C
SCALE HORIZONTAL 1"=5'
VERTICAL 1"=5'

SECTION OF PAVEMENT AT A-A
SCALE HORIZONTAL 1"=5'
VERTICAL 1"=5'

CURB SECTION
SCALE 3/4"=1'

PROFILE LEGEND

Approximate Present Surface of Ground shown by black lines here
Grade to which work shall be done shown by red lines here

General Concrete Curb to be constructed shown in plan this: _____
in section this: _____

TITLE TO STREET
SEPUVEDA AVENUE (between 34th St. and 34th St.) was
dedicated by the City of San Bernardino, California,
in 1905, and is shown on the map of the City of San
Bernardino, California, as a public street.

GRADE DIMINUTION
Grade of Sepulveda Avenue was diminished by
the City of San Bernardino, California, in 1947,
and is shown on the map of the City of San Bernardino,
California, as a public street.

DATE
This plan was prepared by the City of San Bernardino,
California, on August 1, 1948.

FR-M.B. 11-1-48